# History and Military Significance of Whittier Alaska

Patrick Durand

1895 Communities with settlers of European decent.

Eklutna

Nuchek


unris

Kenai

20 80

Kodiak

© 2006 Europa Technologies





## Coastal transport OLGA



Sunrise, Alaska Territory 

Sunrise

Portage Pas

Passage Canal




## Captain F. Glenn, Capt Culp, US ARMY



University of Alaska Anchorage. Archives & Manuscripts Dept.

#### April 1898


War Department and USGS survey parties on beach at Valdez with supply stockpile.



Anchorage Museum of History & Art. Library & Archives.

1898

Portage Bay, Passage Canal



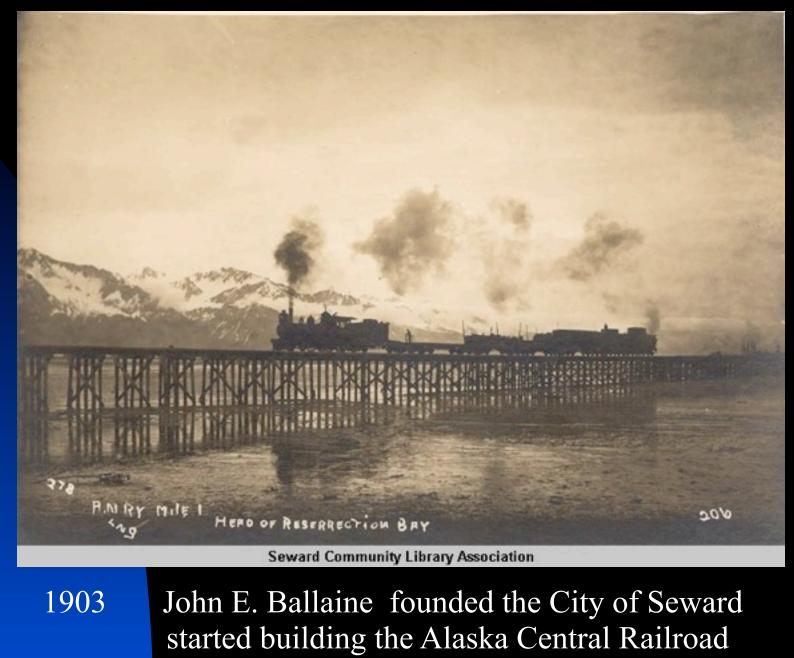
University of Alaska Anchorage. Archives & Manuscripts Dept.

1898

Glenn party on Portage Glacier looking down toward Turnagain Arm.

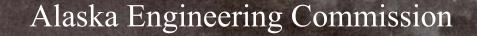



1898Glenn Camp at Portage near Turnagain Arm





The Alaska Northern advanced to Kern Creek and went bust in the recession of 1906.





AEC created March 12, 1914

Lt. Fredrick Mears, Construction Manager Thomas Riggs, Member Chairman, William C. Edes



## 1914 AEC US Army Survey Crew on Portage Glacier



1914 Portage Glacier from moraines in Bear Valley



Alaska State Library - Historical Collections

1914 Samples of Chickaloon coal delivered by dog team at Knik for US Navy steaming test.

## **Reality Check for 1914**

Anchorage did not exist!

The only land route to interior Alaska was the dirt track called the Richardson Highway between Valdez and Fairbanks.

The Copper River & Northwestern Railroad connected to that road at the town of Chitina



Anchorage Museum of History & Art. Library & Archives.

1915 Ship Creek anchorage




1918 Homesteader, John Whitney



Anchorage Museum of History & Art. Library & Archives.

1915 4<sup>th</sup> and F street first year of Anchorage



1917 Laying 12' concrete sidewalks on 4<sup>th</sup> Avenue



Anchorage Museum of History & Art. Library & Archives.

1917 Ship Creek & Anchorage



Anchorage Museum of History & Art. Library & Archives.

1917 The Alaska Railroad reached Chickaloon Navy coal mines and began hauling coal for domestic use and export.

AE COMMISSIONER COL FINEARS LEASS ANCHORAGE FOR THE WAR FRONT SANI 1911. Anchorage Museum of History & Art. Library & Archives.

11 11

U.S

January 1918 Major Mears departs for Europe



Capt Frederick Mears

William Edes





#### August <u>1919</u>

Col Mears returns as Chairman of the AEC Here on the rear of business car A-1 the Colonel and his family often entertained visiting dignitaries during inspection tr<sup>27</sup>ps.



Feb 9, 1923First train over the Tanana River Bridge. At<br/>704 ft. the world's longest single span bridge.



July 15, 1923

President Harding driving Gold Spike



Congressional Inspection Tour of Alaska Railroad after completion by the AEC



Nenana docks on the Tanana River



April 6, 1924

Seattle Douglas World Cruiser in Seward. US Army Air Corps around the world flight. West bound 27,553 mile route took 175 days. 371 hours 11 minutes flight time. Col. Otto F. Ohlson

Alaska Railroad General Manager

August 1928 - December 1945

Retired at age 75



1928 -- 1945



Anchorage Museum of History & Art. Library & Archives.

1930

Snow fleet between Portage and Seward<sub>34</sub>



Sternwheeler River Boat NENANA with military cargo going down the Tanana River. The fleet based in Nenana was Operated by The Alaska Railroad



Lindbergh's Lockheed Sirus on Lotus Lake in China after flying a Great Circle Route from New York to Japan via Alaska



2.5% grades, snow and old bridges in Loop District



1935

Col Otto Ohlson promoted the Matanuska Valley Colony Project which became a source of ready labor.


# Reality check 1937-40

Japan was occupying Korea, China, Indonesia And considering an invasion of Australia.

As of September 1939 Canada was at war with Japan and building western defenses.

The Canadian – American Permanent Joint Board on Defense was created in August 1940.

Territory of Alaska Population 72,524Seward949Anchorage 3,495Juneau 5,729Fairbanks3,455Kodiak 864




Lt. General Simon Bolivar Buckner, Jr. July 18, 1886 June 18, 1945

Col Buchner on July 22, 1940 commanded the Alaska Defense Force.

He was promoted to Brigadier General, Major General and finally Lieutenant General by May 1943 while he was serving in Alaska.

40



Alaska State Library - Historical Collections


May 1941 Fort Mears and Dutch Harbor Naval Base

# Justify the Portage Cutoff

Security considerations
58 route miles shorter
Increased productivity
Lower line maintenance
Passage Canal is Ice Free
Tides of 12 feet on Passage Canal
Railroad and Army control



### Snow fleet between Portage and Seward



Start of tunnel from Passage Canal 44



Anchorage Museum of History & Art. Library & Archives.

Japan attacks at Pearl Harbor

#### December 7, 1941

# December 7, 1941

Travel by aliens prohibited.

- Photos of infrastructure banned.
  - Military policed and inspected all incoming and outgoing passengers.
- Alaska bound travelers screened by the Alaska Travel Control Section.
  - All towns had enforced Blackouts.



December 1941 Armed guards on tunnels and bridges. 47



Archives & Manuscripts Dept. University of Alaska Anchorage

1941 US Army Signal Corp crews working for ACS and the Alaska Railroad.



1941

4<sup>th</sup> Avenue

Anchorage, Alaska

# Anchorage Reality in 1941

- The City ended at 15<sup>th</sup> Avenue.
   Bootleggers Cove was appropriately named.
- Anchorage High and Elementary were In one building on 6<sup>th</sup> Ave.
  - Merrill Field was the big airport.
  - The Glenn Highway was the only dirt track out of town.



1941 Merrill served military and civilian aviation.



Anchorage Museum of History & Art. Library & Archives.

June 3, 1942

Air attack on Dutch Harbor at Fort Mears



Passage Canal side of tunnel project placing fill.



1942 Diversion channel for Whittier Creek 54



Nov 20, 1942


Whittier Tunnel Holing Through Major General Simon B. Buchner Colonel B. B. Talley




#### July 1942

Whittier Railroad Dock being built with materials landed from supply ships and barges entering Passage Canal.





April 3, 1943 US Army Railway Operating Battalion with 25 officers and 1,090 enlisted men arrived to assist.






April 1943 714<sup>th</sup> track gang building Whittier spur track.



## June 1, 1943

First train into the new Whittier Yard 61




Military Sea Transport Service Ship At Alaska Railroad Whittier dock

June 8, 1943

The first troop transport to call at Whittier




June 11, 1943 U.S. Army Port of Whittier senior staff. 63



### 1943 Original wood frame garrison construction




June 11, 1943 Port Of Whittier Engineer Staff Jack Felte, Gen Electrical and Mechanical Super Al Swalling, West Coast Construction Super Lt Col J.M. McGreevy, CO 42<sup>nd</sup> Engineers Maj C. B. Burgoyne, Resident Engineer Robert W. Craig, Chief Draftsman Antone A. Anderson, Chief Engineer<sub>65</sub>



August 1943New ARR depot near completion

BL79.3.774 4x5 copy Railroad yards, looking west from point near dock approach. Depot site in foreground. Whittier, Alaska. 6-8-43 Downgraded to underspiced 323 CO AUN- 18 Mar 57 - AUUU June 8, 1943 Photos of this era were classified SECRET

67



Anchorage Museum of History & Art. Library & Archives.

1943 ARR infrastructure still under construction



1943 Army motor pool, cold storage, laundry<sub>6</sub>etc.



1943

### Alaska Communications System Building The first permanent concrete structure in W



ACS building was a self contained secure site for classified communications and Post Censors Office.

#### October 1943

### The oldest surviving building in Whittier



June 15, 1944 First Diesel locomotives on the Alaska Railroad



The 714th Christmas Special.



Dec. 24 & 25 1944

714<sup>th</sup> Christmas Special Train traveled from Seward all the way to Fairbanks.

## August 15, 1945 Victory Over Japan Day

- Hostilities end.
- Military draw down starts.
- Restrictions on travel are lifted.
- Alaska's strategic military location on the globe has been proven.
- Alaska Railroad's infrastructure other than Whittier is worn out.



1945 Col. Otto Ohlson retired. His green suits, hat and black sedan rail inspection car were trademarks.



#### Col. John P. Johnson ARR GM Jan 1946 – Oct 1953




January 9, 1946 Wind removed the deck of Bear Valley Bridge



## March of 1946

Port of Whittier is closed and turned over to the Alaska Railroad for operation. 78



Seward on Resurrection Bay



September 12, 1946 USNS Gammon discharging at Whittier Dock



#### Alaska Railroad Relief Convoy of 1946

Left Seattle November 24 Arrived Anchorage December 19

18 trucks with 29 men

Traveled 3165 miles in 25 days



Seward Community Library

#### Dec 20, 1946

Maritime strike of 5 months ended with arrival of the SS Alaska in Seward.







May 21, 1947

U.S. vessels were returned to private civilian control. Aleutian Baranof

Denali




Passenger Service resumes to Alaskan ports





only PACIFIC NORTHERN offers both NON-STOP to ANCHORAGE and the famous INSIDE PASSAGE ROUTE to ANCHORAGE - KETCHIKAN - JUNEAU



#### Fly over the weather and the Pacific Ocean




### October 1947

## Commercial Air line service expands.


## Territory of Alaska War time population Flux

- Year Total population Military1940 75,000 1,000
  - 1943 233,000 152,000
  - 194699,000Post war drop1950138,000Cold war





Columbia Lumber Company mill and yard



# **Reality Check for 1951**

All fuel except coal was imported.

Seward Highway was dedicated.

IBM installed the first computer center in Alaska at the payroll and accounting department of the Alaska Railroad in Anchorage.




## June 17, 1952

## Fire destroyed the Whittier Railroad Dock



1954 Buckner building, largest structure in Alaska



Alaska Steam Ship Passenger Service was discontinued in October 1954. Commercial aviation had come of age with large comfortable pressurized aircraft now flying above the worst Alaskan weather.

Pacific Northern Airlines PNA Northwest Orient Airlines Pan American World Airways Alaska Airlines

1954




#### August 1955

USNS Frederick Funston being assisted to Whittier dock by resident Army Transportation Corps Tug 93



1957

Hodge Building named in honor of Colonel Walter William Hodge, CE



1957 Last of temporary housing in Whittier.





## ARR Marginal Wharf at Whittier

96







## East end of Marginal Wharf, Whittier




### Winter 1956/57

#### Record snow fall total 72 feet.



#### April 1957

Record annual snow fall of 72 feet is melting. Photo from front door of Durand family home. The military material in the background would have made this photo subject to censorship.



1957 Ice Worm shuttle service Portage to Whittier



January 3, 1957 Alaska became the 49<sup>th</sup> State of the Union



## John E. Manley ARR General Manager March 2, 1962



## May 18, 1962 First roll on roll off rail barge arrived Whittier



## August 10, 1963 Clair Engle began service with 30 cars



Trailers and road vehicles on the top deck

### Railroad Cars below.





## HydroTrain Roll on Roll off Service





## Barge slip connection at Whittier 107



500 roundtrips in 10 years of service ---- between ----Westminster B.C. &

Whittier Alaska

# Capacity was 58 railcars


1963 - 1974





Pre 1964

Union Oil and US Army POL finger piers Hodge Building in foreground.



Pre 1964

Columbia Lumber Company at Whittier Creek



After March 27, 1964 Only the foundations of the slash burner and power house chimney remain after three tidal waves washed over the mill site.



Ferry Slip destroyed Union Oil and Army POL piers gone. 112



Anchorage Museum of History & Art. Library & Archives.

Rail yard was covered in debris but still in place and serviceable.



Damage to Alaska Railroad Depot



## Marginal Wharf damaged but in service.



Former Colombia Lumber and Union Oil



1945-1968

10,000 gallon USAX tank cars used between Whittier, Anchorage and Fairbanks to supply military fuel needs.

Fort Richardson POL Terminal







MV Bartlett with service to Valdez and Cordova connecting with ARR shuttle at Whittier<sub>8</sub>



## Alaska State Ferry Taku at Whittier Slip



1968 ARCO Prudhoe Bay State # 1 Transportation support for the North Slope Oil Field development provided a boom in traffic for the Alaska Railroad.



## Whittier incorporated as a 2<sup>nd</sup> class City.



#### 1976-78

Rhapsody provided Tourist Cruise service with transfer to trains at Whittier for two seasons.



TAPS pipe loading in Valdez for rail barge shipment to Whittier. 1300 car loads made the ocean trip 90 miles across Prince William Sound.



The Alaska Railroad was transferred from the US Department of Transportation to the State of Alaska for \$26 million.

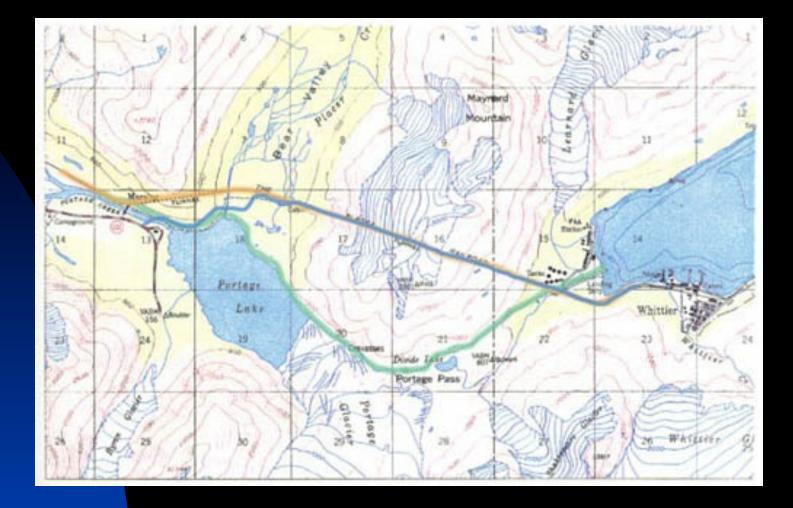


### Bad Friday March 24, 1989

EXXON Valdez oil spill cleanup support from the Port of Whittier.



Bear Valley entry to Anton Anderson Memorial Tunnel. 13,300 foot tunnel accommodates both Alaska Railroad trains and highway traffic.



1998Construction started on Anton AndersonMemorial tunnel under Maynard Mountain



Road way and rails in the longest combined tunnel in America at 13,300 feet.



## 2005 Crui

Cruise Ship Terminal Whittier, Alaska



2004 Whittier port facilities and rail yard. 130



Alaska Railbelt Marine barges by Lynden Inc. Serviced by Alaska West Express in Whittier.



Barge loaded in Seattle bound for Whittier

### 



Stacker reclaimer for loading coal on ships. Cruise ships tie up next door at the Alaska Railroad Dock in Seward Alaska.



#### 1975 - 2006

TOTE Totem Ocean Trailer Express ships with hardened hulls call twice a week at Anchorage from Tacoma.



## Whittier is at the heart of marine and land transportation in Alaska <sub>135</sub>





## Visions of Whittier

1951

## The only constant is change.

136

# Whittier 2011







# **Reference Sources:**

- RAILROAD IN THE CLOUDS by William Wilson
- THE ALASKA RAILROAD by Prince
- GET MEARS by Kit Crittenden
- THE FORGOTTEN WAR Series by Cohen
- GEOLOGY OF THE PORTAGE PASS AREA
- Geological Survey Bulletin 926-D
- Museum of Alaska Transportation & Industry Archive
- Anchorage Historical and Fine Arts Museum Archive





Whittier prior to opening the tunnel to highway traffic.

